#### Macon County BOSA Wayfinding 14 ₩ ##1 Notasulga EE 54 54 53 Tallassee 199 49 81 ELMORE 29 56 42 Tuskegee National 186 38 Forest iπì 32 48 26 11 80 kegee Franklin 80 Shorter 79 7 10 RUS 13 AA CON 29 Î Æ MER T BULLOCK

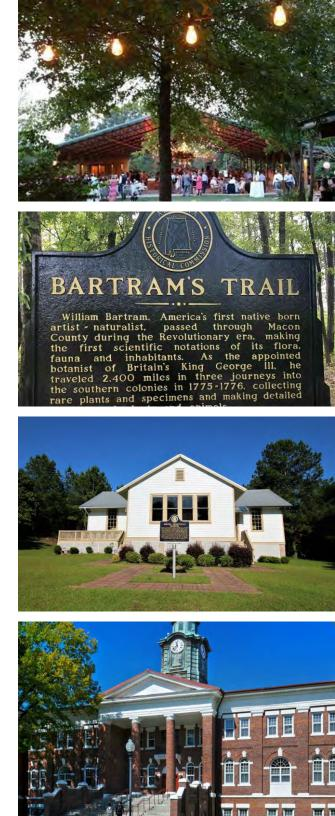
# Wayfinding Systems

#### Purpose

- Help visitors find their destination
- Show visitors all of what Macon County has to offer
- Give visitors a great first impression

#### Strategy

- Objective system for prioritizing/including destinations
- Focus signage on wayfinding corridors
- Design for permanence but with ability for updating
- Countywide consistency but with opportunities for local branding



# Macon County Wayfinding

#### Phase 1

- Complete inventory of destinations
- Criteria for signage "tiers"
- Preliminary evaluation of routes
- Prototypical sign "family" and strategy recommendations

#### Phase 2

- Identification of wayfinding corridors and decision points
- Recommended sign schedule (locations, messages)
- Conceptual designs for sign family, countywide and local template

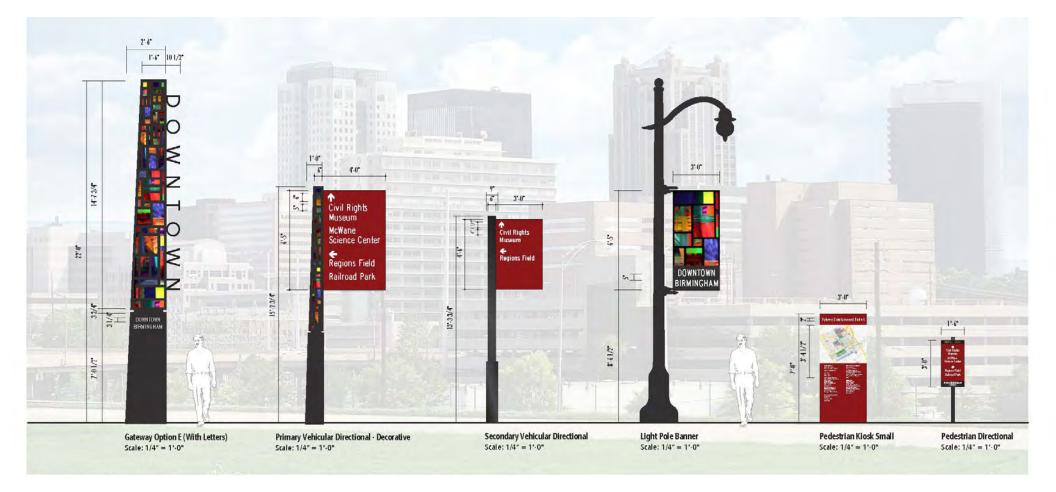


# Macon County Wayfinding

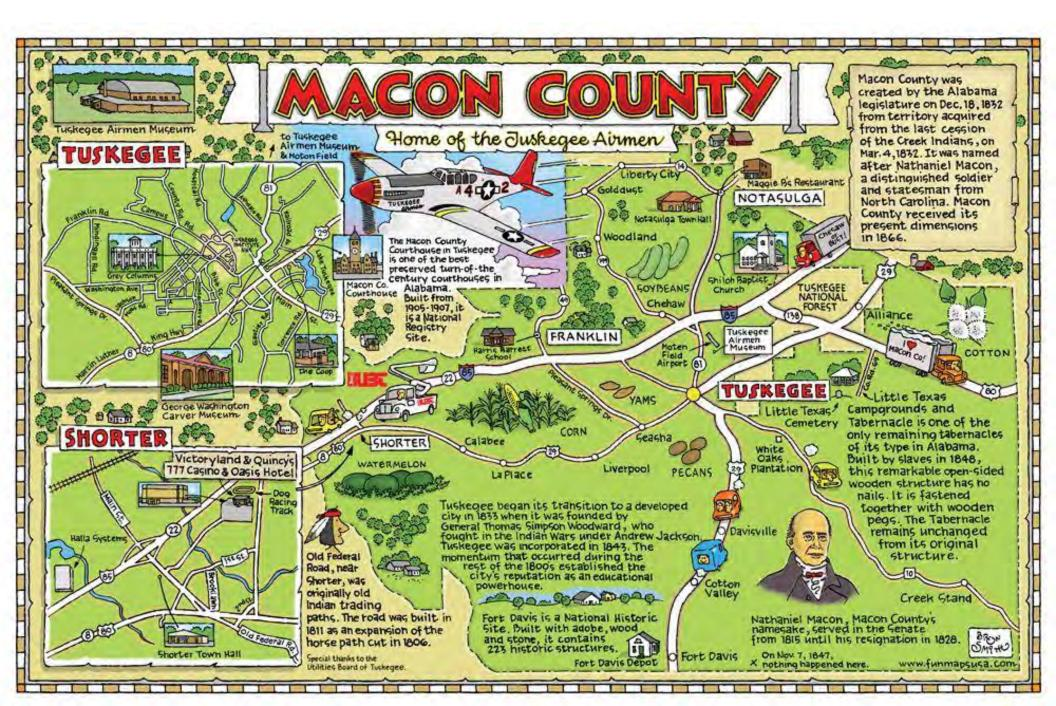
### What's a wayfinding sign family?

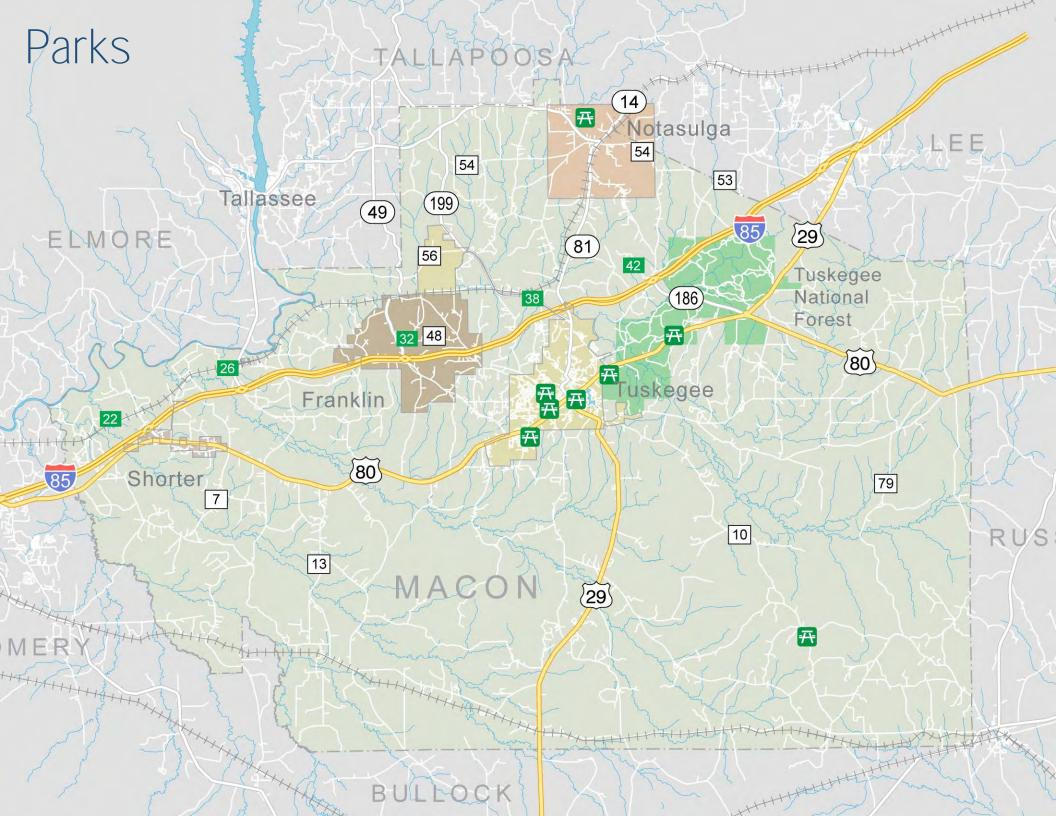
- Gateway signage
- Primary vehicular signs
- Secondary vehicular signs

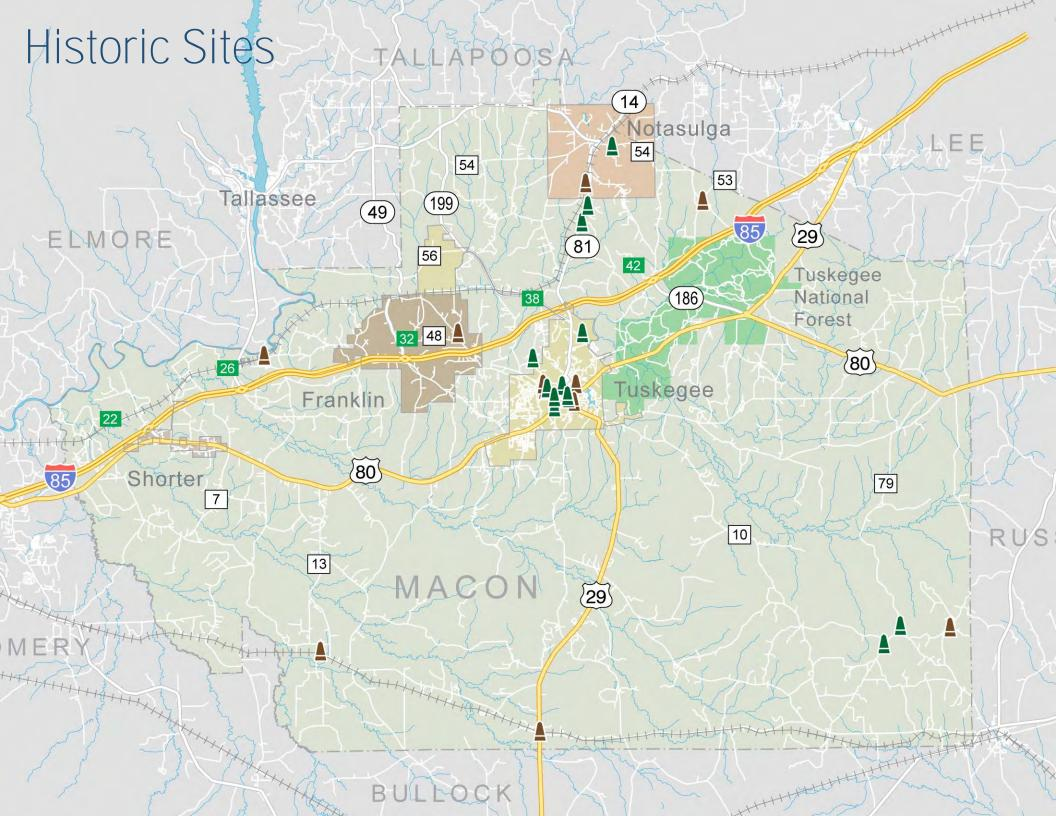
- Pedestrian signs/kiosks
- Markers and on-site signs
- District banners

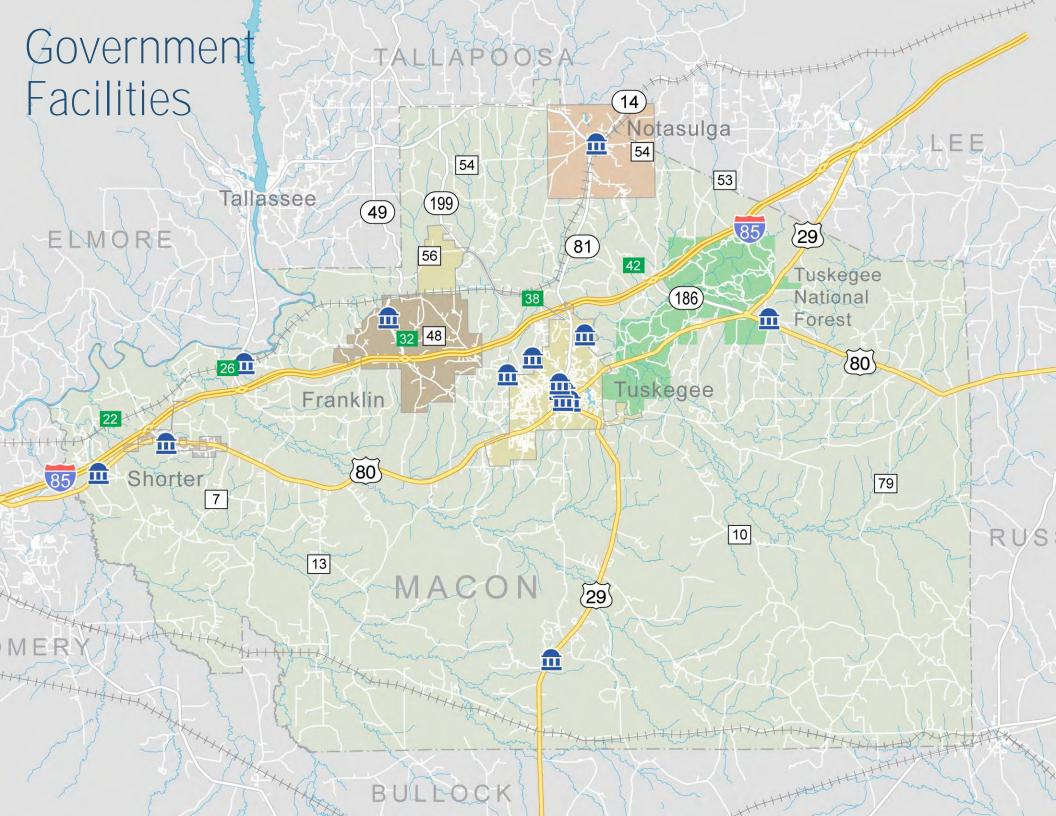


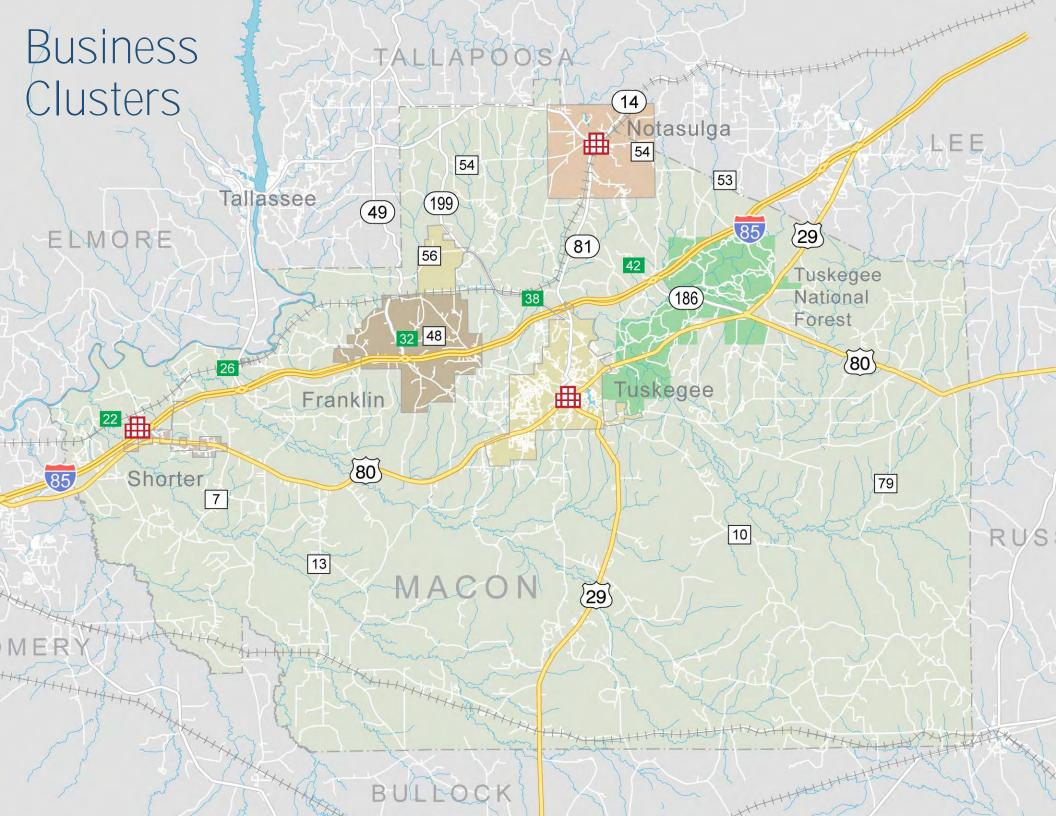
## Macon County Destinations

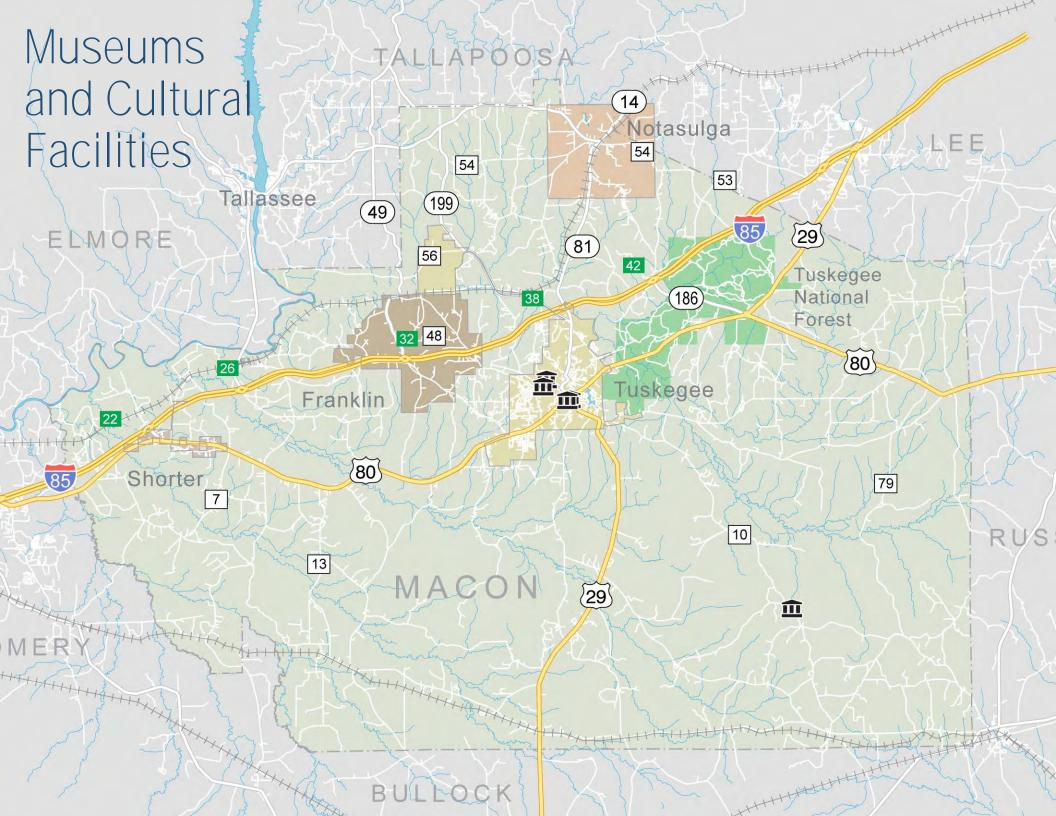


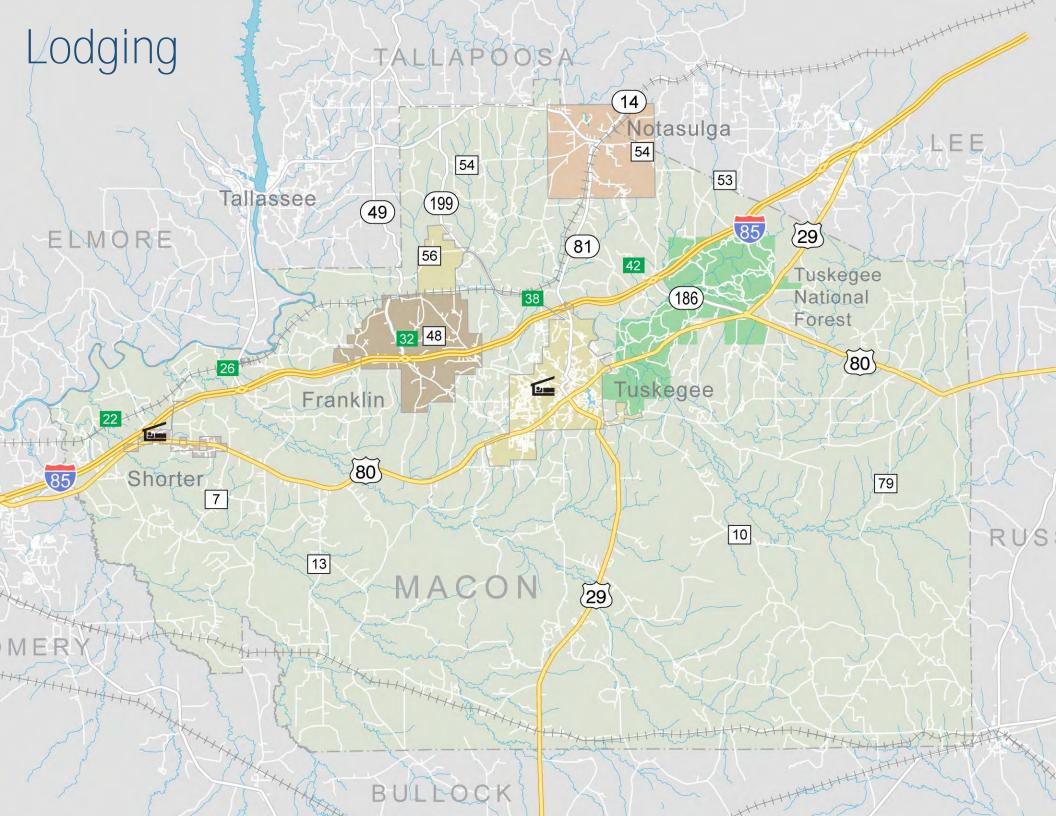


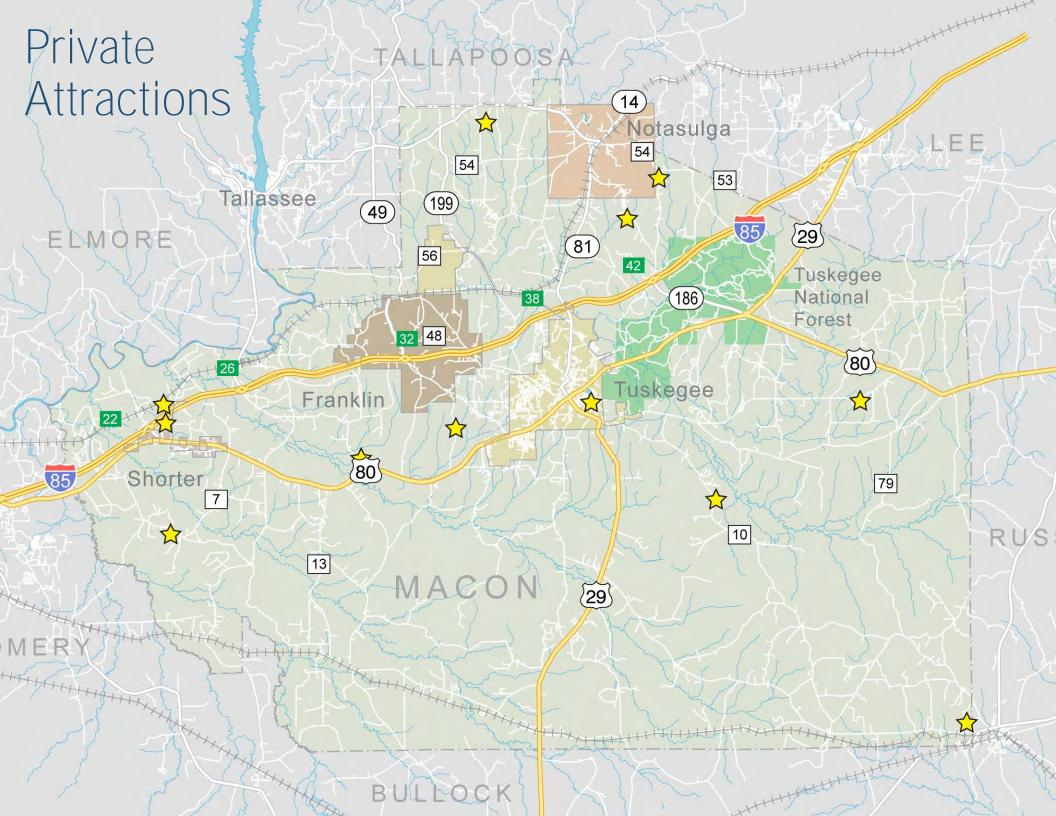




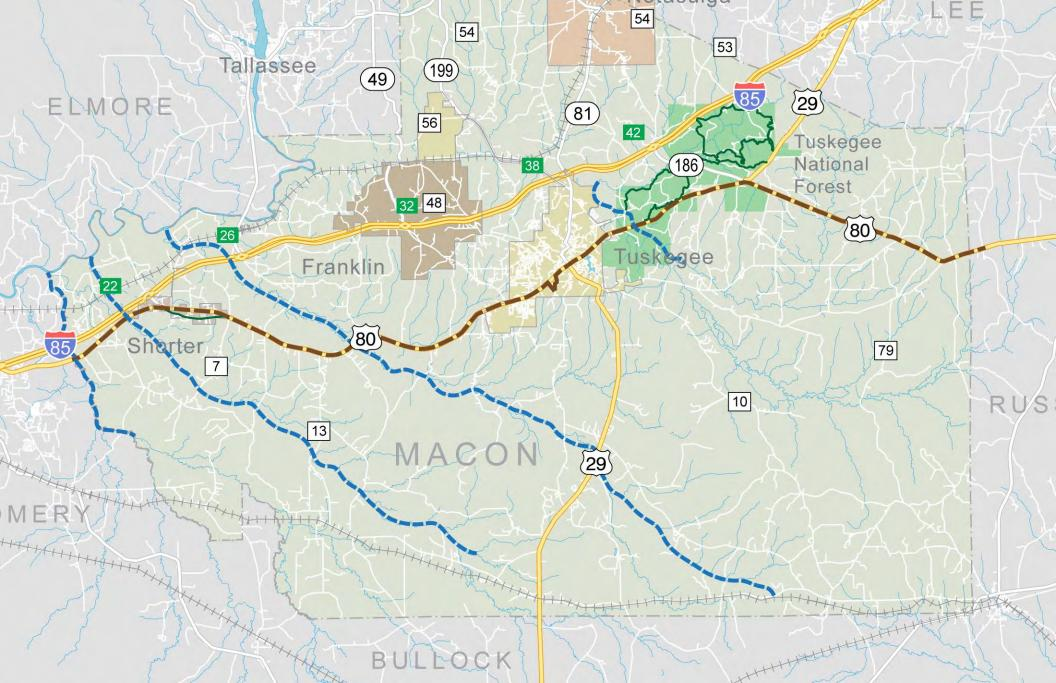


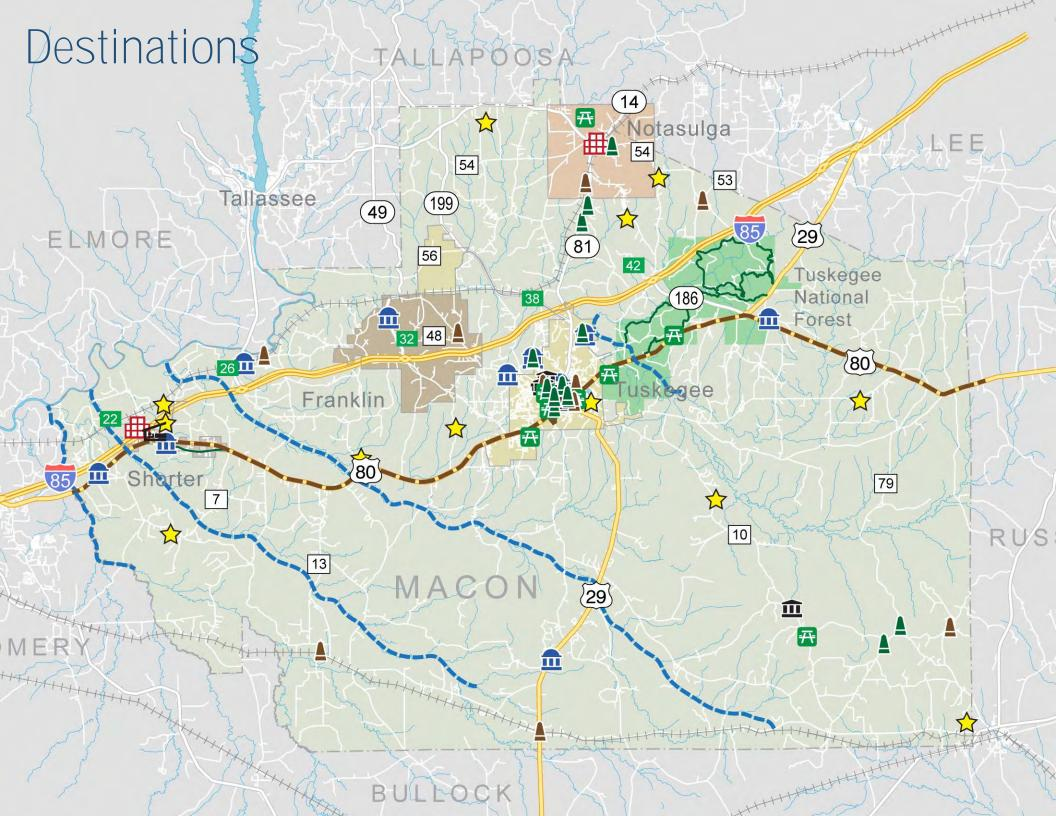




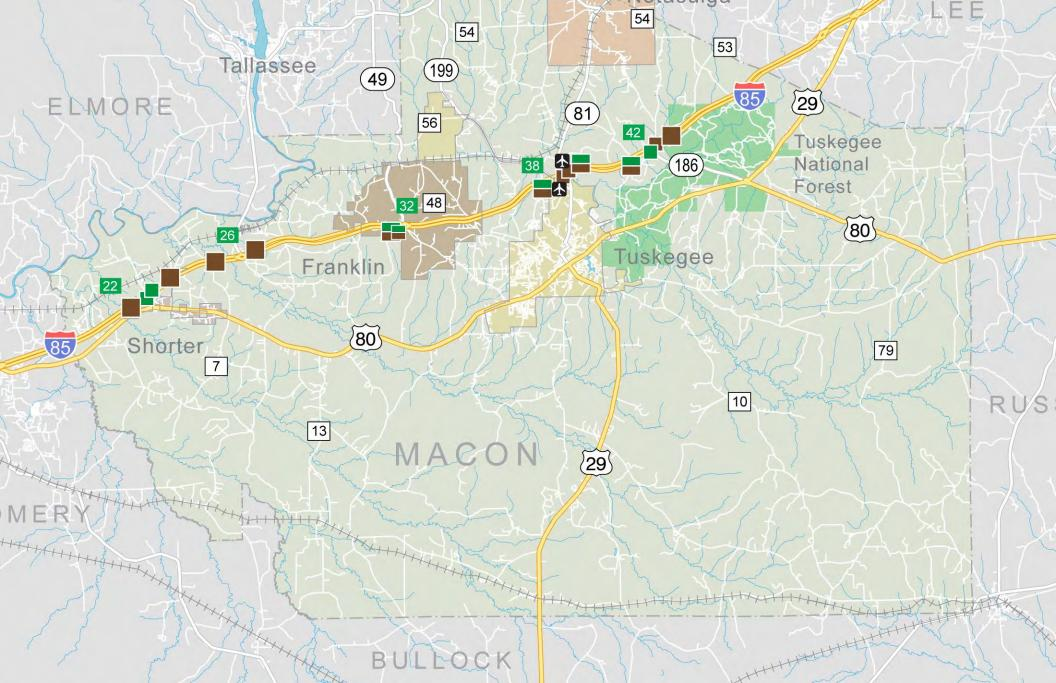


### Recreational and TALLAPOOSA Heritage Trails

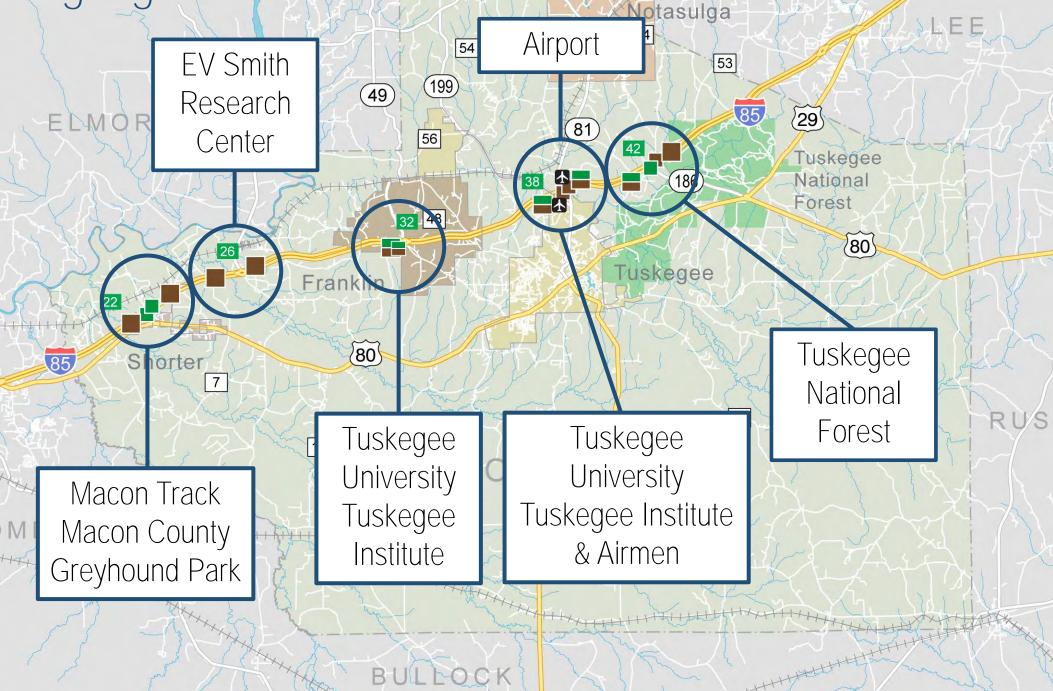


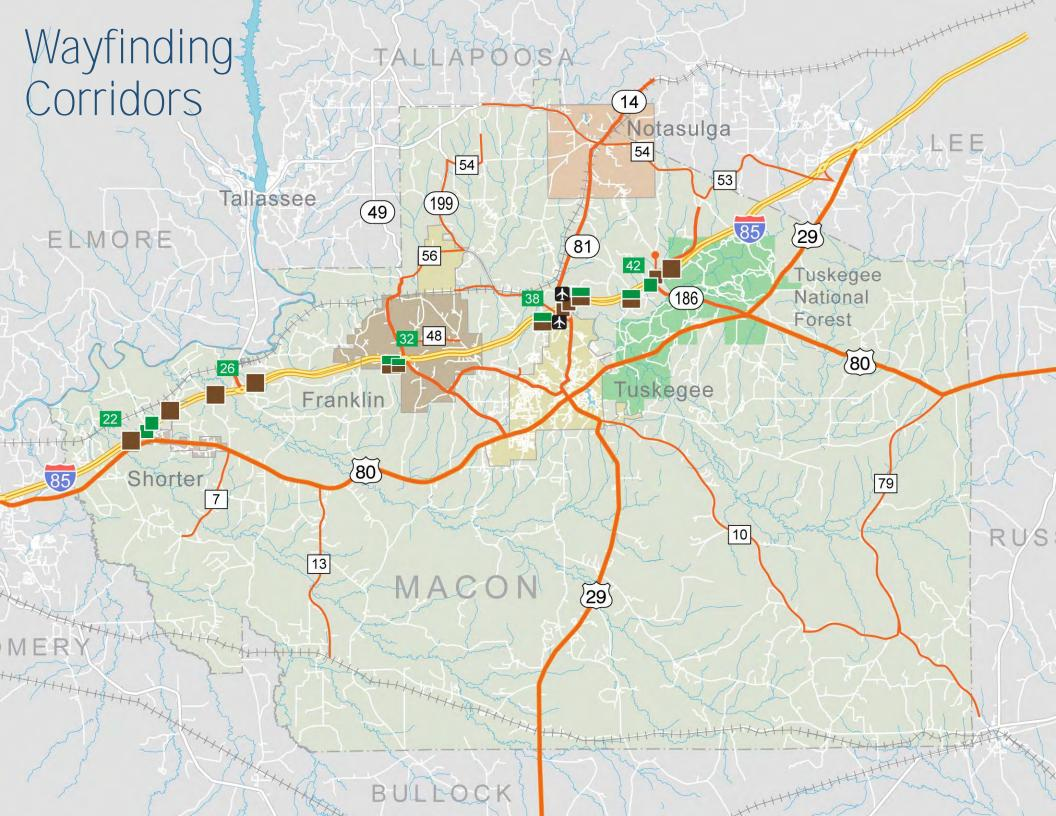


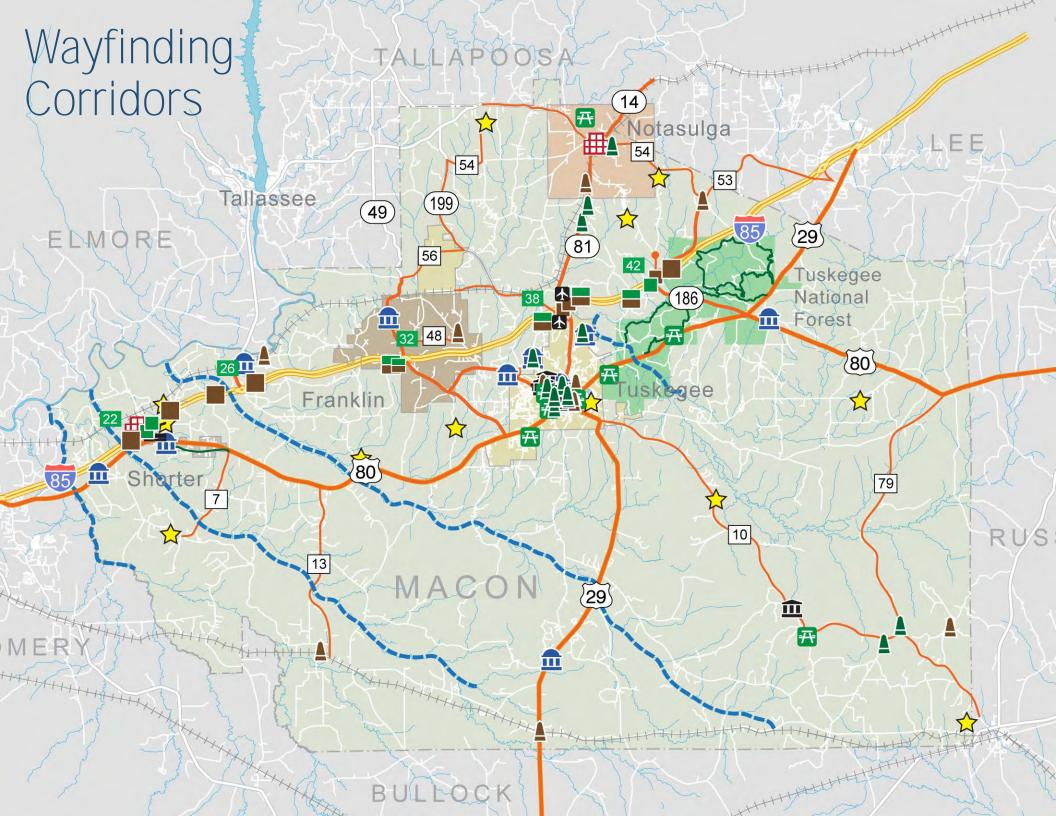
# Existing Interstate TALLAPBORA



#### Existing Interstate TALLAPBORA Signage







# Macon County Wayfinding

#### Next Steps

- Finalize inventory of destinations
- Prepare criteria for signage tiers
- Illustrate prototypical sign "family"

